

#### **Overview**



Location: Ashford, Stafford, Union, Willington and Woodstock

**Description:** 9,546 acres.

Note: This map depicts an approximation of property boundaries. Please obey all postings.

Symbols:

Approximate Boundary

Yale-Myers Forest

**Bigelow Hollow** State Park

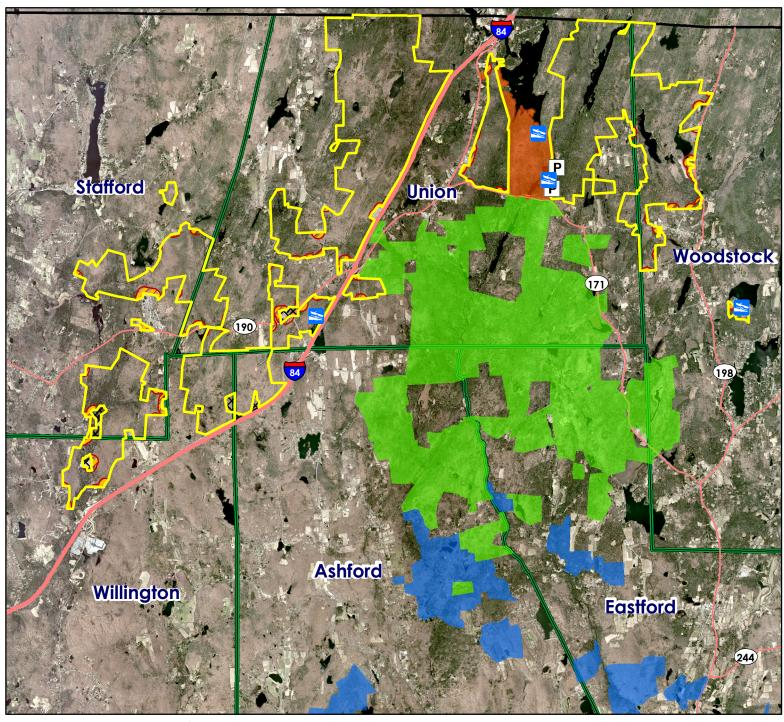
Natchaug State Forest

Parking Area

500ft Firearms Restriction Zones Hunting

Closed to

**Boat Launch** 



Map Date: January 2021; Ortho 2019

8,100 4,050 0 8,100 Feet



### Willington / Stafford South



Location: Willington, Stafford, Ashford and Union

**Description:** 9,546 acres total

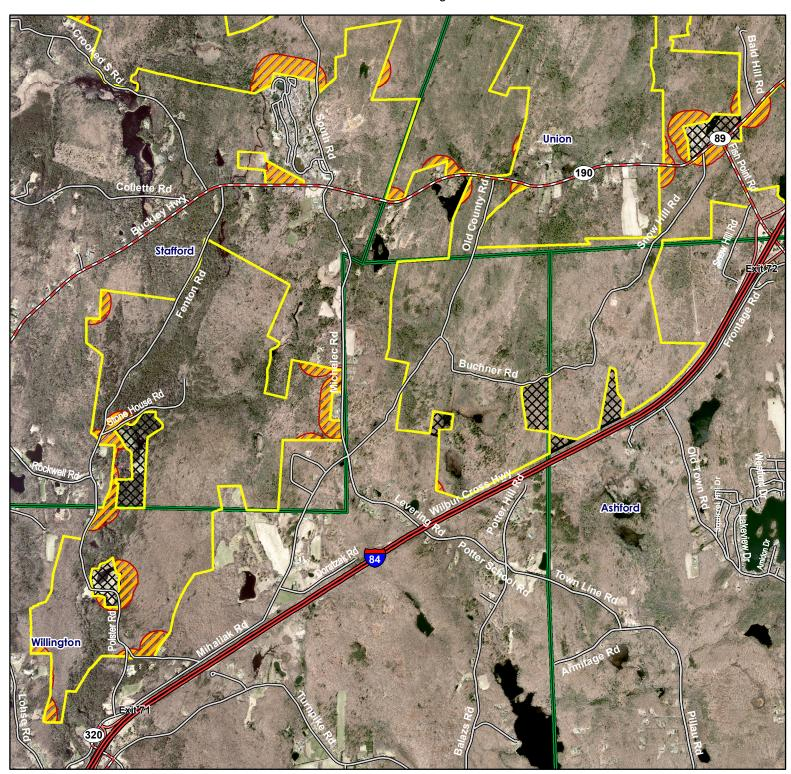
Note: This map depicts an approximation of property boundaries. Please obey all postings.

Symbols:

Approximate Boundary

500ft Firearms Restriction Zones

Closed to Hunting





### **Stafford North**



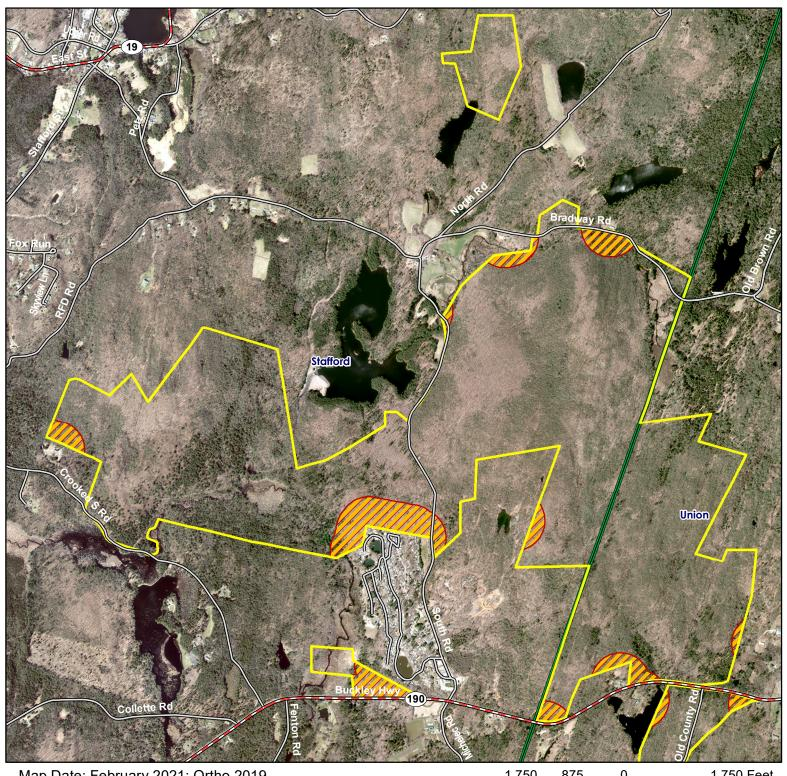
Location: Stafford and Union **Description:** 9,546 acres total.

Note: This map depicts an approximation of property boundaries. Please obey all postings.

Symbols:

Approximate Boundary

500ft Firearms
Restriction Zones





### Nipmuck State Forest SW Union



Location: Union

**Description:** 9,546 acres total.

Note: This map depicts an approximation of property boundaries. Please obey all postings.

Symbols:

Approximate Boundary

500ft Firearms
Restriction Zones

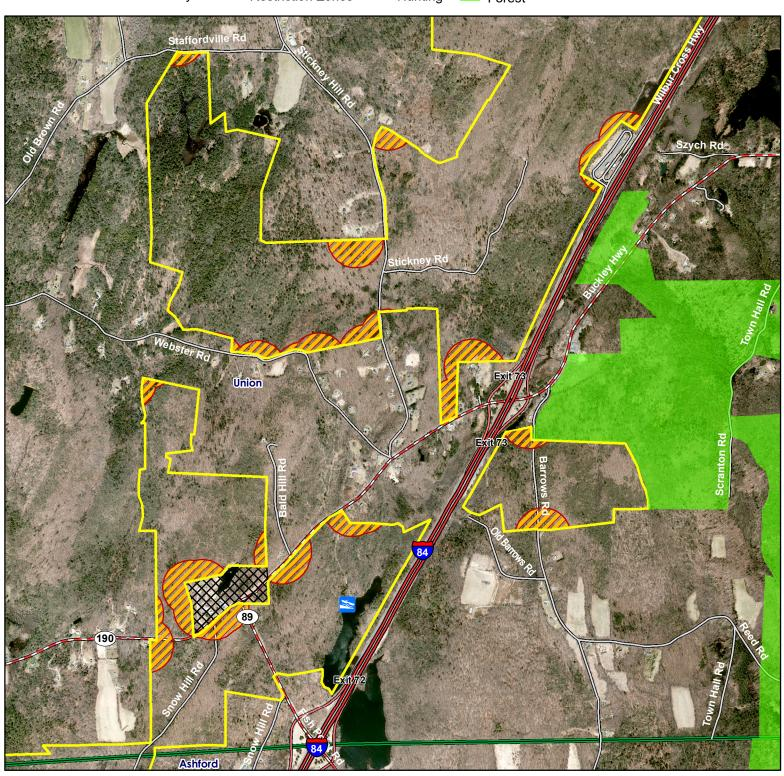
 $\bigotimes$ 

Closed to Hunting

F .

Yale-Myers Forest

**Boat Launch** 





# NW Union



Location: Union

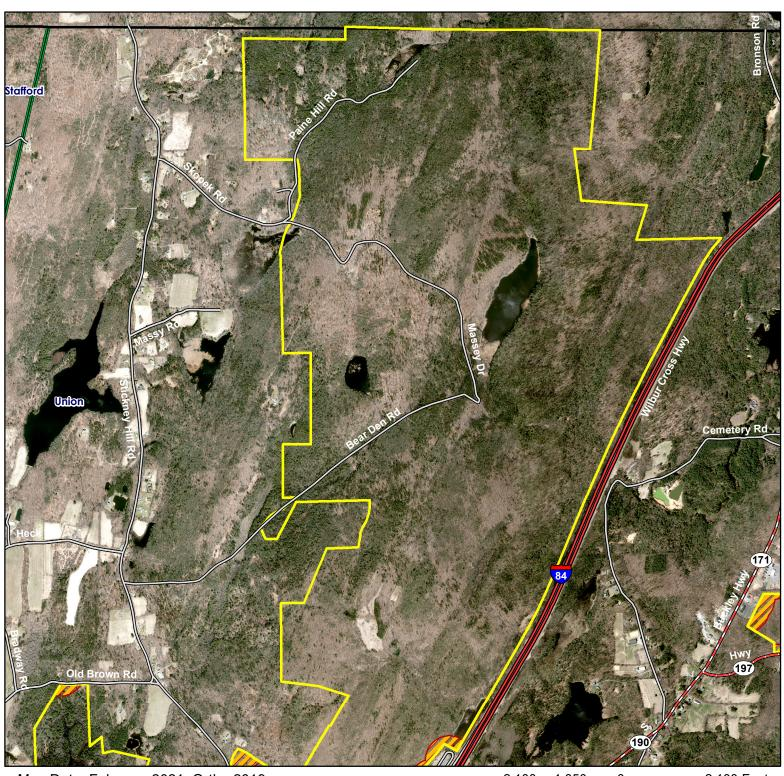
**Description:** 9,546 acres total.

Note: This map depicts an approximation of property boundaries. Please obey all postings.

Symbols:

Approximate Boundary

500ft Firearms Restriction Zones





### **NE Union**



Location: Union and Woodstock

**Description:** 9,546 acres total. Portions adjacent to Bigelow Hollow State Park.

Note: This map depicts an approximation of property boundaries. Please obey all postings.

Symbols:

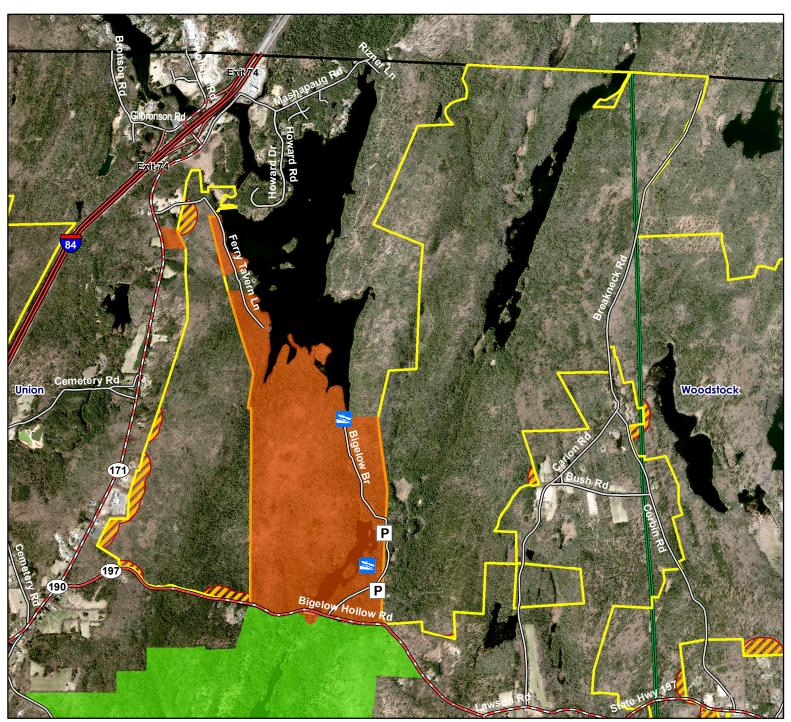
Approximate Boundary

Yale-Myers Forest Bigelow Hollow State Park 500ft Firearms
Restriction Zones

Parking Area

**\$** 

**Boat Launch** 



Map Date: February 2021; Ortho 2019

2,600 1,300 0 2,600 Feet



### North Woodstock



Location: Union and Woodstock **Description:** 9,546 acres total.

Note: This map depicts an approximation of property boundaries. Please obey all postings.

Symbols:

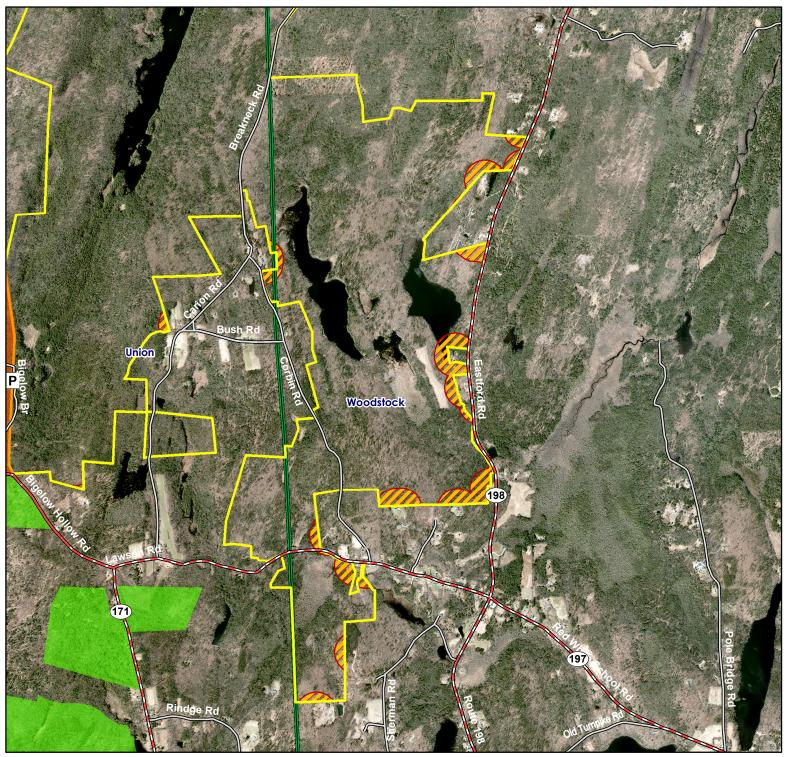
Approximate Boundary

Yale-Myers Forest

Bigelow Hollow State Park

500ft Firearms Restriction Zones

**Parking** Area





### **South Woodstock**



Location: Woodstock

**Description:** 9,546 acres total.

Note: This map depicts an approximation of property boundaries. Please obey all postings.

Symbols:



Approximate Boundary

500ft Firearms Restriction Zones



**Boat Launch** 

